Turnitin A. Syukur Lampiran C13 by Abdul Syukur

Submission date: 14-Apr-2021 01:38PM (UTC+0700) Submission ID: 1558845921 File name: 012 Lampiran C12 Abdul Syukur.pdf (237.22K) Word count: 3213 Character count: 17376 IOP Conference Series: Earth and Environmental Science

PAPER · OPEN ACCESS

Impact of Revegetation of *Rhizopora apiculata* and *Rhizopora stylosa* on The Development of Mangrove Vegetation in Teluk Jor, East Lombok

. To cite this article: S Didik et al 2021 IOP Conf. Ser.: Earth Environ. Sci. 712 012048

View the article online for updates and enhancements.



3rd international conference on bioscience and biotechnology

IOP Publishing

IOP Conf. Series: Earth and Environmental Science 712 (2021) 012048 doi:10.1088/1755-1315/712/1/012048

Impact of Revegetation of *Rhizopora apiculata* and *Rhizopora* stylosa on The Development of Mangrove Vegetation in Teluk Jor, East Lombok

S Didik¹, Zulhalifah², S Abdul^{1,2*}

¹Departement of Biological Sciences Education, Faculty of Teacher Training and Education, Mataram University, Indonesia ²Department of Sciences Education Postgraduate Mataram University

*Corresponding author: zulhalifah547@gmail.com

Abstract. Mangrove degradation has become a source of awareness, especially the government, such as the Indonesian government. This study aims to assess the effect of planting Rhizopora apiculata and Rhizopora stylosa on the growth and development of mangrove species diversity that grows naturally in Teluk Jor, East Lombok. Methods of data collection using the method of observation and transects. Furthermore, the first data were analyzed using descriptive statistics, and the second was the importance of value index analysis and Shannon-Wiener (H') analysis. In this study, five new species were found besides Rhizoproa apiculata and Rhizoproa stylosa. The new species are Avicennia marina, Ceriops tagal, Lumnitzera racemosa, Sonneratia alba, and Sonneratia casidaris. Furthermore, the highest index of importance was Sonneratia alba (tree 239.26, sapling 136.57, and seedling 66.89), and the lowest was Lumnitzera racemosa. Meanwhile, the diversity index is in the medium category, namely 1,451. In this case, the revegetation of two mangrove species in the study location significantly impacts mangrove vegetation growth and development. Therefore, the mangrove revegetation model in Teluk Jor can reference mangrove conservation in other areas.

Keywords: Mangroves, Revegetation, Mangrove Species Richness, and Conservation.

1. Introduction

Indonesia has 3,244,018 ha of mangrove forests and a potential area for planting mangroves of 7,758,411 ha, with 30.7% of mangrove forests in good condition, 27.4% moderately damaged, and 41.9% heavily damaged [1]. The term "mangrove" refers to ecosystems or individual plants [2,3]. Mangrove forest zoning is strongly influenced by substrate, salinity, and letter pairs [4,5,6]. Degradation of mangrove forests, especially in Indonesia, is due to the development of brackishwater ponds and exploitation of wood that has significantly contributed to the destruction of mangrove ecosystems [7]. The loss of mangroves is associated with anthropogenic and natural causes [8,9].

The leading causes of loss of mangrove forests due to urban development, over-harvesting, and shrimp farming have resulted in the loss of 20 to 50% of mangroves worldwide [10]. Also, the rate of mangrove deforestation is the highest in Indonesia (52,000 ha yr-1) [11], which has resulted in the loss of nearly 800,000 ha of forest in just 30 years. So far, mangrove revegetation in Indonesia has only been carried



Content from this work may be used under the terms of the Creative Commons Attribution 3.0 licence. Any further distribution of this work must maintain attribution to the author(s) and the title of the work, journal citation and DOI. Published under licence by IOP Publishing Ltd 1

3rd international conference on bioscience and biotechnology doi:10.1088/1755-1315/712/1/012048

IOP Publishing

IOP Conf. Series: Earth and Environmental Science 712 (2021) 012048

out using one type of mangrove, namely from the genus Rhizophora spp [12,13]. Naturally, mangroves have specific zoning based on plant types suitable for living in the mangrove ecosystem [14,15]. The natural zoning of mangroves from sea to land generally consists of the Avicennia and Sonneratia zones, the Rhizophora, and Bruguiera zones, the Lumnitzera zone, and the Nypa zone [16,13]. Mangrove zoning significantly affects both physically and ecologically, especially on the survival of the mangrove association biota [17]. This can be demonstrated by evaluating the structure of mangrove vegetation in areas that have been rehabilitated [18].

Naturally, two mangrove ecosystems with similar environmental conditions will have similar mangrove vegetation structures [13,14]. Mangroves that a planted need at least 50 years to grow and develop to function like natural mangrove forests [19]. The success of replanting mangroves on the South Coast of East Lombok has a positive impact on environmental restoration, as seen from the diversity of fauna [20]. In this regard, of the study's objectively to assess the impact of planting Rhizopora apiculata and Rhizopora stylosa on the growth and development of natural mangrove species in Teluk Jor, East Lombok. The results of this research can be used as a benchmark in assessing previous mangrove revegetation programs' success and conducting conservation activities in various areas that have degraded mangrove ecosystems, especially on the islands of Lombok, Sumbawa, and mangrove in Indonesia.

2. Methods

The research location is Teluk Jor, East Lombok (Figure 1). The research was conducted for 5 months from January to May 2020 in Teluk Jor, East Lombok. The research used is descriptive research with an explorative orientation. The research location has two seasons. The eastern season in the local tradition is called summer or dry season (April-November) and the west season is called the rainy season (December-March). The total area of mangrove areas in the southern part of the coast of Lombok Island is 596.03 ha [21], and the area of mangrove vegetation in the study location is 61.52 ha.

The research sample was determined by using the purposive sampling method; this method is based on certain considerations. The study population was all mangrove communities, and the research samples were all types of mangrove categories in the research plot. The research sample was taken as many as 5 points with different location conditions, where T1 and T5 are near the sea, T2 and T4 are near ponds and densely populated settlements, and T3 is close rivers.

Mangrove vegetation data were collected using the transect method. The research location is divided into 5 points; at each observation point, a line transect is drawn perpendicular to the 100 m long coastline. Then, for each transect, sample plots (squares) were made. Next, identify all mangrove species in the square, count the number of tree stands, the number of saplings, and the number of seedlings/tillers. Measure the stem's circumference, where the measurement is taken at the chest height of an adult (DBH = 1.3 m from ground level). Each rod was measured using a sewing meter and then recorded for each type.

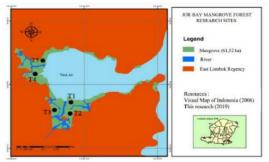


Figure 1. Map of Teluk Jor.

 3rd international conference on bioscience and biotechnology
 IOP Publishing

 IOP Conf. Series: Earth and Environmental Science 712 (2021) 012048
 doi:10.1088/1755-1315/712/1/012048

The line transect method is a method to determine the types of natural forest vegetation. The transect is drawn perpendicular to the 100 m long coastline. Then, from the data obtained, analysis and importance value index and diversity index (H ') were carried out. The Shannon-Wiener diversity index (H ') is calculated by the formula [22], as follows:

$$H' = -\sum Pi \ln Pi$$
, when $Pi = \frac{ni}{N}$

The importance value index is used to determine the types that have the most important role. The significance value of a species ranges from 0-300. The formula is as follows [23]:

$$INP = KR + DR + FR$$

3. Results and Dicussion

3.1. Composition of Mangrove Plant Types

The mangroves in Teluk Jor were identified as many as four families Aviceniaceae, Sonneratiaceae, Rhizoporaceae, Combretacea from seven species *Avicennia marina, Sonneratia alba, Sonneratia casidaris, Rhizopora stylosa, Rhizopora apiculata, Ceriops tagal*, and *Lumnitzera racemosa*. Sonneratiaceae is the most dominant of all other individuals by life stage (tree 29%, sapling 60%, and seedling 11%). The composition of mangrove species is dominated by members of the Sonneratiaceae family, which constitute 54% of the study location's total species. Three families of natural mangrove species were found (Aviceniaceae, Combretaceae, and Sonneratiaceae). In comparison, one family Rhizoporaceae is a species planted when the mangrove forest is damaged. The number of mangrove species in the research location is higher than that in Maitara Island, North Maluku, which consists of four species (*Rhizopora apiculata, Rhizopora mucronata, Rhizopora stylosa, and Sonneratia alba*) [24]. The same research reports natural mangrove forests Pemongkong is dominated by *Sonneratia alba* [25]. This supports that the mangroves in Teluk Jor have been thriving in revegetation to become natural mangroves after being damaged.

					(Catego	ry								
Tree (10x10)							Sapling (5x5)					Seedling (2 x 2)			
Species	T1	T2	Т3	T4	T5	T1	T2	T3	T4	T5	T1	T2	T3	Τ4	T5
S. alba	25	9	14	17	5	14	1	91	16	12	-	-	11	12	5
S. casidaris	-	-	3	-	-	-	-	19	-	-	-	-	-	-	-
R. apiculata	-	4	-	1	-	10	58	-	1	7	-	33	-	-	4
R. stylosa	2	-	-	-	-	10	-	-	-	-	10	-	13	-	-
C. tagal	-	-	-	-	2	-	-	17	-	13	-	-	-	-	2
L. racemosa	-	-	-	-	-	-	-	10	-	-	-	-	-	-	-
A. marina	-	-	-	-	2	-	10	-	-	2	-	-	10	-	-
Total Number 84					291				100						

Table 1. Composition of mangrove species (trees, saplings, and seedlings) on each transect.

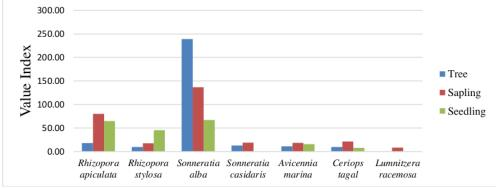
Information : T (Transect)

3.2. Mangrove community structure

The results showed that Sonneratia alba species had the highest index of importance for all stages of mangrove growth (Figure 2). Furthermore, the lowest importance value index was Lumnitzera racemosa. It can be seen that the vegetation structure in the Teluk Jor mangrove ecosystem is also composed of Ceriops tagal species, even though the area is the result of revegetation with the species Rhizopora spp. The presence of Ceriops tagal indicates that naturally, this species can overgrow in the area. This shows that Ceriops tagal is a very suitable species for living with environmental conditions in Teluk Jor.



Related to the mangrove community structure is the value of the Importance Value Index (INP). The importance value index shows how vital a plant species is to its ecosystem [14]. Also, the heterogeneity of the type, size, or diameter of the tree trunks and the distance between trees is marker natural ecosystems [11]. Meanwhile, the *Sonneratia alba* species can reach a climax community [26]. Apart from the index of importance, the diversity index is an essential parameter in a vegetation study. The diversity value of a community depends on the number of species and the number of individuals. In this case, the general diversity index will be high on the community composed of many types, and no species dominate.





Conversely, species diversity will be low if the community comprises few species and dominant species [27]. The mangrove vegetation diversity index in Teluk Jor is classified as moderate at 1.451 (table 2). Compared with the diversity index in Gili Sulat, which is 2.246, the mangrove vegetation index in Teluk Jor has a smaller value [28]. The high diversity index in Gili Sulat is due to the high uniformity of species in that location, and none of them dominate. In contrast, the Teluk Jor area has less species uniformity, meaning that the number of individuals for each species is not the same, so certain species tend to be dominated.

No	Species	Number of Individuals	Pi	In Pi	Pi . In Pi
1	Rhizopora apiculata	118	0.251	-1.382	-0.347
2	Rhizopora stylosa	35	0.074	-2.597	-0.193
3	Sonneratia alba	232	0.494	-0.706	-0.348
4	Sonneratia casidaris	22	0.047	-3.062	-0.143
5	Avicennia marina	24	0.051	-2.975	-0.152
6	Ceriops tagal	34	0.0672	-2.637	-0.189
7	Lumnitzera racemosa	10	0.021	-3.850	-0.082
	Number Total	475			-1.451
H'					

The vegetation of an ecosystem always gets influence from the environment. The physical and chemical characteristics of the environment are listed in table 3. Overall, the five transects did not differ significantly in environmental factors, except for salinity and substrate depth. The difference in depth and into the substrate causes the dominant vegetation to grow at various growth rates in the area to be different. As though the *Rhizophora* spp is suitable for living in areas with muddy to sandy mud substrates [13,14]. Therefore, in this study, it can be assumed that mangroves' environmental conditions

4

3rd international conference on bioscience and biotechnology

IOP Publishing

IOP Conf. Series: Earth and Environmental Science 712 (2021) 012048 doi:1

doi:10.1088/1755-1315/712/1/012048

are suitable for the growth of natural species and revegetated species (*Rhizopora apiculata*, and *Rhizopora stylosa*).

	Table 3. Physical and chemical characteristics of the mangrove ecosystem in Teluk Jor.									
No	Environmental									
	Parameters	Transect 1	Transect 2	Transect 3	Transect 4	Transect 5	Average			
1	pH	7	7	6	6.6	6.8	6.6			
2	Salinity (%)	33	33	30	25	25	29.2			
3	Temperature (°C)	29	29	28	28	28	28.4			
4	Substrate depth (cm)	35	33	30	25	20	28.6			
5	Substrate type	Muddy								

On the other hand, the dominance of each mangrove species indicates the substrate condition and the success of planting *Rhizopora* spp. For example, *Sonneratia alba* is one of the dominant from the Sonneratiaceae family. This shows that the species is capable of breeding in the Teluk Jor area. The dominance of this type of mangrove is related to the substrate conditions suitable for the growth and development of two families (Aviceniaceae, Combretacea). This indicates revegetation activities' success mangrove revegetation is fauna diversity [29]. Also, several elements need to be considered in conservation management, including the surrounding community's involvement. Replanting must involve mangrove species that are locally available according to the zone where they grow naturally.

4. Conclusion

The Indonesian government has done a lot of mangrove revegetation through replanting, especially in Lombok island. This study shows that the Rhizoporaceae family can increase the growth and stability of the mangrove ecosystem on the south coast of East Lombok. Further research on the suitability of an area for planting with the Rhizoporaceae family needs to be carried out for the replanting program.

5. Acknowledgments

The authors would like to thank Dr. Didik Santoso, M.Sc and Dr. Drs. Abdul Syukur, M.Si and colleagues who have provided support.

References

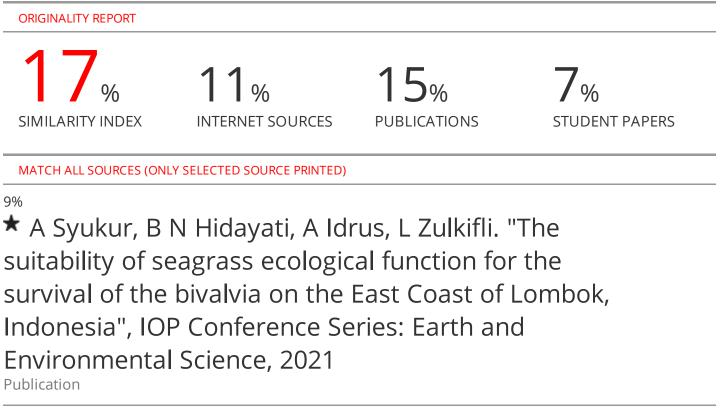
- [1] Faridah-Hanum I Latiff A Hakeem KR & Ozturk M (eds) 2013 Mangrove ecosystems of Asia: status, challenges and manag strategies, Springer Verlag, New York.
- [2] Tomlinson PB 2016 The botany of mangroves, 2 edn, Cambridge University Press, Cambridge, UK.
- [3] Hartati L H 2016 Identifikasi jenis-jenis kerusakan ekosistem hutan mangrove akibat aktivitas manusia di Kelurahan Lowulowu Kecamatan Lea-Lea Kota Baubau. Jurnal Penelitian Pendidikan Geografi, 1(4) 30-45.
- [4] Mughofar A Masykuri M & Setyono P 2018 Zonasi Dan Komposisi Vegetasi Hutan Mangrove Pantai Cengkrong Desa Karanggandu Kabupaten Trenggalek Provinsi Jawa Timur. *Journal of Natural Resources and Environmental Management*, 8(1) 77-85.
- [5] Tefarani R Martuti N K T & Ngabekti S 2019 Keanekaragaman spesies mangrove dan zonasi di wilayah Kelurahan Mangunharjo Kecamatan Tugu Kota Semarang, *Life Science*, 8(1) 41-53.
- [6] Baderan D K 2019 Struktur Vegetasi Dan Zonasi Mangrove Di Wilayah Pesisir Kecamatan Kwandang Kabupaten Gorontalo Utara Provinsi Gorontalo, *Jurnal Biologi Makassar*, 4(1) 20-30.
- [7] Ilman M Dargusch P & Dart P 2016 A Historical Analysis of the Drivers of Loss and Degradation of Indonesia's Mangroves', Land Use Policy, vol. 54, pp. 448–459.
- [8] Vannucci M (ed) 2004 Mangrove Management and Conservation: Present and Future, United Nations University, Tokyo.

 3rd international conference on bioscience and biotechnology
 IOP Publishing

 IOP Conf. Series: Earth and Environmental Science 712 (2021) 012048
 doi:10.1088/1755-1315/712/1/012048

- [9] Amin B 2018 Kondisi Morfometrik *Rhizophora Apiculata* Pada Kawasan Dengan Aktivitas Antropogenik Berbeda Di Pesisir Timur Indragiri Hilir, Sumatera (Morphometric Conditions of *Rhizophora apiculata* In Area With Different Anthropogenic Activities In The East Coast Of Indragiri Hilir, Sumatra). Asian Journal Of Environment, History And Heritage, 2(1) 113-121.
- [10] McLeod E & Salm RV 2006 Managing Mangroves for Resilience to Climate Change, The World Conservation Union (IUCN), Gland, Switzerland.
- [11] Murdiyarso D Purbopuspito J Kauffman JB Warren MW Sasmito SD Donato DC Manuri S Krisnawati H Taberima S & Kurnianto S 2015 The potential of Indonesian mangrove forests for global climate change mitigation, *Nature Climate Change*, 5(12) 1089–1092.
- [12] Anwar H & Mertha I G 2017 Komposisi Jenis Mangrove Di Teluk Gerupuk Kabupaten Lombok Tengah, Jurnal Sangkareang Mataram, 3(2) 25-31.
- [13] Ahyadi H Sani L H Riandinata S K & S Hadi 2018 The Condition of Mangrove Ecosystem Around Shipyard Project Site at Lembar Bay, Lombok. Dipresentasikan pada seminar 1st International Conference and Workshop of Bioscience and Biotechnology, Mataram, 27 November 2018.
- [14] Supriharyono 2009 Konservasi Ekosistem Sumber Daya Hayati di Wilayah Pesisir dan Laut Tropis, Pustaka Pelajar, Yogyakarta.
- [15] Idrus A A 2014 Mangrove Gili Sulat Lombok Timur. Arga Puji Press, Mataram.
- [16] Bengen D G 2003 Hutan Mangrove Fungsi dan Manfaatnya. Yogyakarta : Kanisus.
- [17] Sani L H Candri D A Ahyadi H & Farista B 2019 Struktur Vegetasi Hutan Mangrove Alami dan rehabilitasi Pesisir Selatan Pulau Lombok. Jurnal Biologi Tropis, 19(2) 268-276.
- [18] Wijaya N I & Huda M 2018 Monitoring Sebaran Vegetasi Mangrove yang Direhabilitasi Di Kawasan Ekowisata mangrove Wonorejo Surabaya, Jurnal Ilmu dan Teknologi Kelautan Tropis, 10(3) 747-755.
- [19] Luo Z Sun OJ & Xu H 2010 A comparison of species composition and stand structure between planted and natural mangrove forests in Shenzhen Bay, South China. *Journal of Plant Ecology*, 3(3) 165–174.
- [20] Idrus A A Syukur A & Zulkifli L 2019 The diversity of fauna in mangrove community: Success replanting of mangroves species in South Coastal East Lombok, Indonesia. In *Journal of Physics: Conference Series*, 1402(3) 1-6.
- [21] Idrus A A Syukur A & Zulkifli L 2020 The Evidence of *Rhizopora* as a Potential Species to Improve Mangrove Recovery on the Southern Coast of Lombok Island, Indonesia. *Proceedings of ICST*, 1-8.
- [22] Sulistiyowati H 2009 Biodiversitas Mangrove Di Cagar Alam Pulau Sempu. *Jurnal Sainstek*, 8(1) 59-63.
- [23] Kusmana C & Melyanti A R 2017 Keragaman Komposisi Jenis Dan Struktur Vegetasi Pada Kawasan Hutan Lindung Dengan Pola Phbm Di Bkph Tampomas, Kph Sumedang, Perum Perhutani Divisi Regional Jawa Barat Dan Banten Species Composition and Vegetation Structure of Protected Forest Area using. *Jurnal Silvikultur Tropika*, 8(2) 123-129.
- [24] Subur R & Sarni S 2018 Kapasitas Adaptif Mangrove Pada Pulau Kecil Mikro Studi Di Pulau Maitara Kota Tidoer Kepulauan Propinsi Maluku Utara, Jurnal Biologi Tropis, 18(2) 123–33.
- [25] Sani L H Candri D A Ahyadi H & Farista B 2019 Struktur Vegetasi Hutan Mangrove Alami dan rehabilitasi Pesisir Selatan Pulau Lombok. Jurnal Biologi Tropis, 19(2) 268-276.
- [26] Molles Jr Manuel C & A A Sher 2019 Ecology: Concepts and Applications, 8th Edition, McGrawHill Education, New York.
- [27] Akbar N Marus I Haji I Abdullah S Umalekhoa S Ibrahim F S & Tahir I 2017 Struktur Komunitas Hutan Mangrove Di Teluk Dodinga, Kabupaten Halmahera Barat Provinsi Maluku Utara, *Jurnal Enggano*, 2(1) 78-89.
- [28] Idrus A A Syukur A & Zulkifli L 2018 The perspective of local community's on mangrove resilience and needs conservation along the southern coast of Lombok Island, Indonesia. *Proceedings of ICPS*, 595–598.

Turnitin A. Syukur Lampiran C13



Exclude quotes	On	Exclude matches	< 5 words
Exclude bibliography	On		